

# // Organizational Structure



Project Owner/Sponsor



Public Redevelopment Authority







Single-purpose Implementation Agent (Public Funding)



Community Awareness (Private Funding)

## //Atlanta Streetcar Program





- Opened for revenue service on December 30, 2014
- Cooperative effort led by:
  - City of Atlanta
  - Downtown Atlanta Community Improvement District
  - Atlanta Downtown Improvement District, Inc. (ADID)
  - Metropolitan Atlanta Rapid Transit Authority (MARTA)
- \$99 million capital investment
- \$47.7 million from TIGER II Discretionary Grant









# //Atlanta Streetcar Program





#### **22 MILES**

of Transit & Transportation Infrastructure

### 60+ MILES

Citywide Transit Network \$3+

**BILLION** 

Capital Costs

### // Atlanta Streetcar System Plan





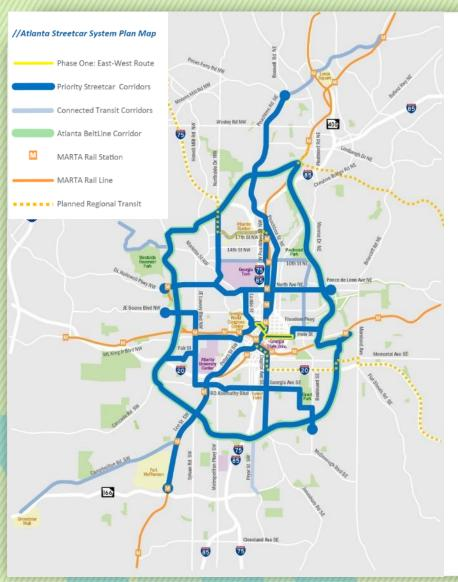
- A supplement to the Connect Atlanta Plan and the Strategic Implementation Plan
- Multi-year effort to develop a vision for implementation of transit throughout the City of Atlanta
- Provides policy framework for expansion of the Atlanta Streetcar currently in operations
- Next step: Finalize the plan and coordinate with other Connect Atlanta Plan amendments for City Council approval





## // Proposed System Plan



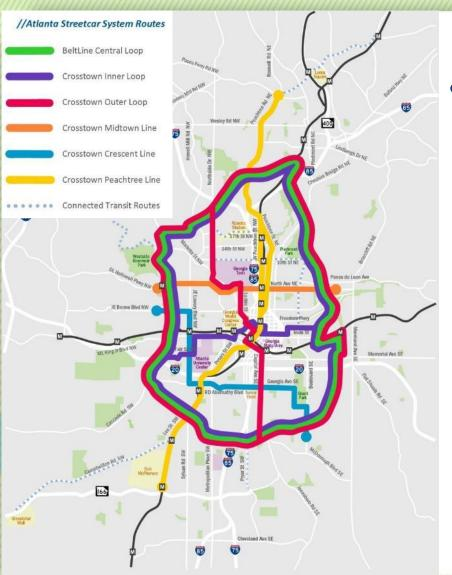


- Priority Streetcar Network
  - 50 miles of streetcar routes
- Connected Transit Network
  - 18 miles of new/enhanced transit service interfacing with streetcar system

# // Conceptual Operating Plan





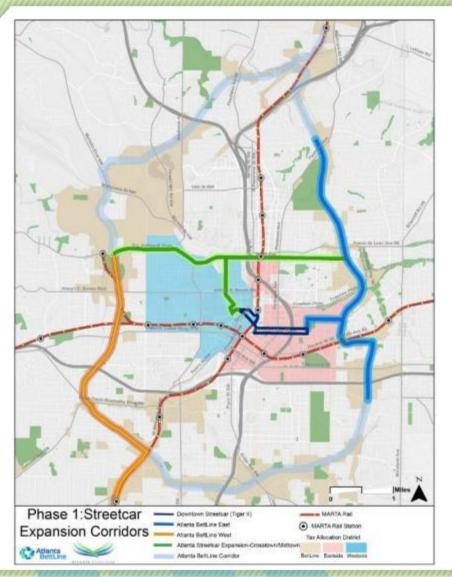


- Proposed streetcar routing promotes:
  - More one-seat rides
  - Seamless connections to MARTA and regional services
  - Serves existing riders and attracts new transit ridership
  - Supports efficient and cost-effective operations

## // Environmental Assessment







- Atlanta BeltLine East
   Montgomery Ferry Road to
   Glenwood Avenue;
   Irwin Street (5.9 miles)
- Atlanta BeltLine West
   D. L. Hollowell Pkwy to
   University Avenue (4.6 miles)
- Crosstown
   North Avenue;
   Luckie Street (4.8 miles)

## // Atlanta Streetcar Extension







- Extends the current 2.7-mile Atlanta Streetcar to the Atlanta BeltLine Eastside Trail
- City applied for USDOT 2015 TIGER VII
   Discretionary Grant Application to request
   \$29.3 million in Federal funding
- Details of the project include:
  - Length: 1.8 miles double-track
  - # Stops: 3
  - Vehicles: 2
  - Frequency: 10-15 minutes
  - Capital Cost: \$65.4 million
  - Construction: Spring 2017
  - Estimated Revenue Service: Late 2019



