REGIONAL REVIEW NOTIFICATION

Atlanta Regional Commission • 40 Courtland Street NE, Atlanta, Georgia 30303 • ph: 404.463.3100 • fax:404.463.3105 • www.atlantaregional.com

Date: 7/26/2004

ARC REVIEW CODE: R407261

TO: Potentially Affected Local Governments and Other Interested Parties FROM: Charles Krautler, Executive Director

The Atlanta Regional Commission (ARC) has received the following proposal and is initiating a regional review to seek comments from potentially impacted jurisdictions and agencies. The ARC requests your comments regarding related to the proposal not addressed by the Commission's regional plans and policies.

<u>Name of Proposal:</u> The Reserve at Cranbrook <u>Review Type:</u> Development of Regional Impact

Description: The proposed development is a residential community that will have a retail component at its base. The site is located along LaVista Road just north of Cheshire Bridge Road. An existing apartment development, Cranbrook, is one the site and consists of 203 units that will be demolished for development of the proposed site. The proposed community will consist of 480 residential units that will be approximately half apartments and half condominiums. In addition, a maximum of 60,000 square feet of retail uses will be on the site.

<u>Submitting Local Government</u>: City of Atlanta <u>Date Opened</u>: 7/26/2004 <u>Deadline for Comments</u>: 8/9/2004 <u>Earliest the Regional Review can be Completed</u>: 8/25/2004

THE FOLLOWING LOCAL GOVERNMENTS AND AGENCIES ARE RECEIVING NOTICE OF THIS REVIEW:

ARC LAND USE PLANNING ARC DATA RESEARCH GEORGIA DEPARTMENT OF NATURAL RESOURCES CITY OF ATLANTA SCHOOLS ARC TRANSPORTATION PLANNING ARC AGING DIVISION GEORGIA DEPARTMENT OF TRANSPORTATION FULTON COUNTY ARC ENVIRONMENTAL PLANNING GEORGIA DEPARTMENT OF COMMUNITY AFFAIRS GEORGIA REGIONAL TRANSPORTATION AUTHORITY DEKALB COUNTY

Attached is information concerning this review.

If you have any questions regarding this review, Please call Mike Alexander, Review Coordinator, at (404) 463-3302. If the ARC staff does not receive comments from you by 8/9/2004, we will assume that your agency has no additional comments and we will close the review. Comments by email are strongly encouraged.

The ARC review website is located at: http://www.atlantaregional.com/qualitygrowth/reviews.html .



REGIONAL REVIEW NOTIFICATION

Atlanta Regional Commission • 40 Courtland Street NE, Atlanta, Georgia 30303 • ph: 404.463.3100 • fax:404.463.3105 • www.atlantaregional.com



11.10

1.4

DEVELOPMENT OF REGIONAL IMPACT

DRI- REQUEST FOR COMMENTS

Instructions: The project described below has been submitted to this Regional Development Center for review as a Development of Re (DRI). A DRI is a development of sufficient project of sufficient scale or importance that it is likely to have impacts beyond the jurisdict the project is actually located, such as adjoining cities or neighboring counties. We would like to consider your comments on this propos development in our DRI review process. Therefore, please review the information about the project included on this form and give us you in the space provided. The completed form should be returned to the RDC on or before the specified return deadline.

Preliminary Findings of the RDC: <u>The Reserve at Cranbrook</u> See the Preliminary Report.

Comments from affected party (attach additional sheets as needed):

Local Government:	Please Return this form to: Mike Alexander, Atlanta Regional Commission
Department:	40 Courtland Street NE Atlanta, GA 30303 Ph. (404) 463-3302 Fax (404) 463-3254
Telephone: ()	malexander@atlantaregional.com
Signature: Date:	Return Date: <i>8/9/2004</i>

PRELIMINARY REPORT SUMMARY

PROPOSED DEVELOPMENT:

The Reserve at Cranbrook is a proposed residential community with a retail component that will replace an existing apartment complext of 203 units. The proposed development will consist of 480 residential units that will be approximately have apartments and half condominiums, and a maximum of 60,000 square feet of retail uses. The proposed development is located along LaVista Road just north of Cheshire Bridge Road.

PROJECT PHASING:

The project will be built in one phase with a build out date of 2006.

GENERAL

Preliminary

Final Report

Report:

Due:

According to information on the review form or comments received from potentially affected governments:

Is the proposed project consistent with the host-local government's comprehensive plan? If not, identify inconsistencies.

The project site is currently zoned RG-3. The project is proposing a PD-MU or PDH zoning classification to allow for the proposed residential and commercial uses. According to information submitted with the, review, the proposed development is not consistent with the future land use map for the City of Atlanta.

Is the proposed project consistent with any potentially affected local government's comprehensive plan? If not, identify inconsistencies.

To be determined during the review.

Will the proposed project impact the implementation of any local government's short-term work program? If so, how?

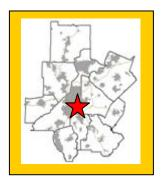
To be determined during the review.

Will the proposed project generate population and/or employment increases in the Region? If yes, what would be the major infrastructure and facilities improvements needed to support the increase?

Yes, the proposed development would increase services and employment opportunities in the area for existing and future residents.

What other major development projects are planned near the proposed project?





Preliminary Report:	July 26, 2004	DEVELOPMENT OF REGIONAL IMPACT	Project:	The Reserve at Cranbrook #614
Final Report Due:	August 25, 2004	<u>Review Report</u>	Comments Due Bv:	August 9, 2004

The ARC has reviewed other major development projects, known as Area Plan (1984 to1991) or as a DRI (1991 to present), within a two-mile radius of the proposed project.

Year	Name
2002	Lindbergh Plaza
1998	Lindbergh TOD
1997	Post Briarcliff
1986	Gray Properties Residential
1985	Lenox 400
1985	Wood Hills

Will the proposed project displace housing units or community facilities? If yes, identify and give number of units, facilities, etc.

Based on information submitted for the review, the proposed development will replace an existing 203 apartment unit complex.

Will the development cause a loss in jobs? If yes, how many?

No.

Is the proposed development consistent with regional plans and policies?

The proposed development is consistent with many of the ARC's regional goals and policies. The proposed development is an infill development that will replace an existing 203 unit apartment complex. The proposed development will include 480 unit apartments and condominiums and neighborhood retail oriented toward LaVista Road, which Regional Development Policy 3 encourages: increasing opportunities for mixed use development, infill and redevelopment.

Parking garages are proposed in between the residential buildings. Wide sidewalks along LaVista Road will encourage pedestrian movement and activity along LaVista Road. The development is also proposing a bus shelter for the bus systems that run along LaVista Road.

The proposed development also has a unique opportunity to implement many actions proposed in the Cheshire Bridge Road Study completed by the City of Atlanta in 1999. The vision for the Cheshire Bridge Road corridor is to create a community that is pedestrian friendly and neighborhood-oriented. The neighborhood oriented retail and multi-family residential buildings of the proposed development help to create the community envisioned in the study. It is recommended that the proposed site plan continue to reflect principles and actions set forth in the Cheshire Bridge Road Study.

PRELIMINARY REPORT

Regional Development Plan Policies

- 1. Provide development strategies and infrastructure investments to accommodate forecasted population and employment growth more efficiently.
- 2. Guide an increased share of new development to the Central Business District, transportation corridors, activity centers and town centers.
- 3. Increase opportunities for mixed-use development, infill and redevelopment.
- 4. Increase transportation choices and transit-oriented development (TOD).
- 5. Provide a variety of housing choices throughout the region to ensure housing for individuals and families of diverse incomes and age groups.
- 6. Preserve and enhance existing residential neighborhoods.
- 7. Advance sustainable greenfield development.
- 8. Protect environmentally sensitive areas.
- 9. Create a regional network of greenspace that connects across jurisdictional boundaries.
- 10. Preserve existing rural character.
- 11. Preserve historic resources.
- 12. Inform and involve the public in planning at regional, local and neighborhood levels.
- 13. Coordinate local policies and regulations to support the RDP.
- 14. Support growth management at the state level.

BEST LAND USE PRACTICES

Practice 1: Keep vehicle miles of travel (VMT) below the area average. Infill developments are the best at accomplishing this. The more remote a development the more self contained it must be to stay below the area average VMT.

Practice 2: Contribute to the area's jobs-housing balance. Strive for a job-housing balance with a three to five mile area around a development site.

Practice 3: Mix land uses at the finest grain the market will bear and include civic uses in the mix.

Practice 4: Develop in clusters and keep the clusters small. This will result in more open space preservation. Practice 5: Place higher-density housing near commercial centers, transit lines and parks. This will enable more walking, biking and transit use.

Practice 6: Phase convenience shopping and recreational opportunities to keep pace with housing. These are valued amenities and translate into less external travel by residents if located conveniently to housing. Practice 7: Make subdivisions into neighborhoods with well-defined centers and edges. This is traditional development.

Practice 8: Reserve school sites and donate them if necessary to attract new schools. This will result in neighborhood schools which provide a more supportive learning environment than larger ones. Practice 9: Concentrate commercial development in compact centers or districts, rather than letting it spread out in



strips.

Practice 10: Make shopping centers and business parks into all-purpose activity centers. Suburban shopping centers and their environs could be improved by mixing uses and designing them with the pedestrian amenities of downtowns.

Practice 11: Tame auto-oriented land uses, or at least separate them from pedestrian-oriented uses. Relegate "big box" stores to areas where they will do the least harm to the community fabric.

BEST TRANSPORTATION PRACTICES

Practice 1: Design the street network with multiple connections and relatively direct routes.

Practice 2: Space through-streets no more than a half mile apart, or the equivalent route density in a curvilinear network.

Practice 3: Use traffic-calming measures liberally. Use short streets, sharp curves, center islands, traffic circles, textured pavements, speed bumps and raised crosswalks.

Practice 4: Keep speeds on local streets down to 20 mph.

Practice 5: Keep speeds on arterials and collectors down to 35 mph (at least inside communities).

Practice 6: Keep all streets as narrow as possible and never more than four traffic lanes wide. Florida suggests access streets 18 feet, subcollectors 26 feet, and collectors from 28 feet to 36 feet depending on lanes and parking. Practice 7: Align streets to give buildings energy-efficient orientations. Allow building sites to benefit from sun angles, natural shading and prevailing breezes.

Practice 8: Avoid using traffic signals wherever possible and always space them for good traffic progression. Practice 9: Provide networks for pedestrians and bicyclists as good as the network for motorists.

Practice 10: Provide pedestrians and bicyclists with shortcuts and alternatives to travel along high-volume streets. Practice 11: Incorporate transit-oriented design features.

Practice 12: Establish TDM programs for local employees. Ridesharing, modified work hours, telecommuting and others.

BEST ENVIRONMENTAL PRACTICES

Practice 1: Use a systems approach to environmental planning. Shift from development orientation to basins or ecosystems planning.

Practice 2: Channel development into areas that are already disturbed.

Practice 3: Preserve patches of high-quality habitat, as large and circular as possible, feathered at the edges and connected by wildlife corridors. Stream corridors offer great potential.

Practice 4: Design around significant wetlands.

Practice 5: Establish upland buffers around all retained wetlands and natural water bodies.

Practice 6: Preserve significant uplands, too.

Practice 7: Restore and enhance ecological functions damaged by prior site activities.

Practice 8: Detain runoff with open, natural drainage systems. The more natural the system the more valuable it will be for wildlife and water quality.

Practice 9: Design man-made lakes and stormwater ponds for maximum environmental value. Recreation, stormwater management, wildlife habitat and others.

Practice 10: Use reclaimed water and integrated pest management on large landscaped areas. Integrated pest management involves controlling pests by introducing their natural enemies and cultivating disease and insect resistant grasses.

Practice 11: Use and require the use of XeriscapeTM landscaping. XeriscapingTM is water conserving landscape methods and materials.

BEST HOUSING PRACTICES

Practice 1: Offer "life cycle" housing. Providing integrated housing for every part of the "life cycle". Practice 2: Achieve an average net residential density of six to seven units per acre without the appearance of crowding. Cluster housing to achieve open space.



Practice 3: Use cost-effective site development and construction practices. Small frontages and setbacks; rolled curbs or no curbs; shared driveways.

Practice 4: Design of energy-saving features. Natural shading and solar access.

Practice 5: Supply affordable single-family homes for moderate-income households.

Practice 6: Supply affordable multi-family and accessory housing for low-income households.

Practice 7: Tap government housing programs to broaden and deepen the housing/income mix.

Practice 8: Mix housing to the extent the market will bear.

LOCATION

Where is the proposed project located within the host-local government's boundaries?

The proposed development is located in the City of Atlanta on LaVista Road just north of Cheshire Bridge.

Will the proposed project be located close to the host-local government's boundary with another local government? If yes, identify the other local government.

The site is entirely within the City Atlanta in Fulton County; however, the proposed development borders DeKalb County

Will the proposed project be located close to land uses in other jurisdictions that would benefit, or be negatively impacted, by the project? Identify those land uses which would benefit and those which would be negatively affected and describe impacts.

To be determined during the review.

ECONOMY OF THE REGION

According to information on the review form or comments received from potentially affected governments:

What new taxes will be generated by the proposed project?

Estimated value of the development is \$65,000,000 with an expected \$1,000,000 in annual local tax revenues.

How many short-term jobs will the development generate in the Region?

Short-term jobs will depend upon construction schedule.

Is the regional work force sufficient to fill the demand created by the proposed project?

Yes.

In what ways could the proposed development have a positive or negative impact on existing industry or business in the Region?



The proposed development will increase employment opportunities and the need for services to the area. However, the proposed development will also provide many of these services through the proposed community oriented retail.

NATURAL RESOURCES

Will the proposed project be located in or near wetlands, groundwater recharge area, water supply watershed, protected river corridor, or other environmentally sensitive area of the Region? If yes, identify those areas.

Watershed Protection

The project property is in the Chattahoochee Corridor River Basin. It is not on or near any tributary stream and is not subject to any river-related regulations. The project is proposed on an already developed site.

Storm Water/Water Quality

The project should adequately address the impacts of the proposed development on stormwater runoff and downstream water quality. During construction, the project should conform to the relevant state and federal erosion and sedimentation control requirements. After construction, water quality will be impacted due to polluted stormwater runoff. The estimated amounts of pollutants that will be produced after construction of the proposed development are presented below. These estimates are based on some simplifying assumptions for typical pollutant loading factors (lbs./ac/yr.) ARC has estimated these loading factors based on the results of regional storm water monitoring data from the Atlanta Region. The impervious areas are based on estimated averages for land uses in the Atlanta Region. These estimates are generalized for the metropolitan area and do not necessarily the higher densities found in dense urban areas. The loading factors for townhouse/apartment uses assume an impervious area of 48 percent. However, the plans show an estimated impervious coverage of about 85-90 percent. Because the impervious surface amounts are higher than the estimates, pollutant loads are likely to be higher than those developed in this analysis. The following table summarizes the results of the analysis using the townhouse/apartment land use factors:

Pollutant loads (Ib./yr.)									
Land Use	Land Area (acres)	TP	TN	BOD	TSS	Zinc	Lead		
Townhouse/Apartment	9.65	10.13	103.35	646.55	5838.25	7.33	1.35		
TOTAL	9.65	10.13	103.35	646.55	5838.25	7.33	1.35		

Pollutant	loads ((lb./yr.)
i endiant			,

Total Impervious: 85% in this analysis

In order to address post-construction stormwater runoff quality, the project should implement stormwater management controls (structural and/or nonstructural) as found in the Georgia Stormwater Management Manual (<u>www.georgiastormwater.com</u>) as applicable, as well as meet the stormwater management quantity and quality criteria outlined in the Manual. Where possible, the project should utilize the stormwater better site design concepts included in the Manual.

HISTORIC RESOURCES



Will the proposed project be located near a national register site? If yes, identify site.

To be determined during the review.

In what ways could the proposed project create impacts that would damage the resource?

To be determined during the review.

In what ways could the proposed project have a positive influence on efforts to preserve or promote the historic resource?

To be determined during the review.

INFRASTRUCTURE Transportation

Georgia Regional Transportation Authority Review Findings

This DRI proposal is being considered for review under the Georgia Regional Transportation Authority Non-expedited Review. The proposed development, The Reserve at Cranbrook, will replace the existing Cranbrook Apartments on LaVista Road (SR 236). The Reserve at Cranbrook will consist of 480 residential units (240 apartments and 240 condominiums) with a maximum of 60,000 square feet of retail space. Two full movement driveways will provide site access via LaVista Road replacing four curb cuts that serve the existing site. The westernmost driveway will be aligned with the access driveway to Cheshire Square across the street on LaVista Road. Build out year is scheduled for 2006.

How much traffic (both average daily and peak am/pm) will be generated by the proposed project?

URS Corporation performed the transportation analysis. GRTA and ARC review staff agreed with the methodology and assumptions used in the analysis. The net trip generation is based on the rates published in the 7th edition of the Institute of Transportation Engineers (ITE) Trip Generation report; they are listed in the following table:

Land Use	A.N	A. Peak Ho	our	P.N	24-Hour		
	Enter	Exit	2-Way	Enter	Exit	2-Way	2-Way
Apartments							
240 Units	24	97	121	69	34	103	1,029
Condominiums							
240 Units	18	86	104	57	21	78	871
Retail							
60,000 square feet	70	45	115	96	98	194	5,493
Total Project Trip Generation	112	228	340	222	153	375	7,393
Trip Generation of Existing							
Site	-21	-38	-59	-59	-51	-110	-873
TOTAL NEW TRIPS	91	190	281	163	102	265	6,520

Preliminary Report:	July 26, 2004	DEVELOPMENT OF REGIONAL IMPACT	Project:	The Reserve at Cranbrook #614
Final Report Due:	August 25, 2004	<u>Review Report</u>	Comments Due By:	August 9, 2004

What are the existing traffic patterns and volumes on the local, county, state and interstate roads that serve the site?

Incorporating the trip generation results, the transportation consultant distributed the traffic on the current roadway network. An assessment of the existing Level of Service (LOS) and projected LOS based on the trip distribution findings helps to determine the study network. The results of this exercise determined the study network, which has been approved by ARC and GRTA. If analysis of an intersection or roadway results in a substandard LOS "D", then the consultant recommends improvements.

Projected traffic volumes from the Regional Travel Demand Model are compared to the assigned capacity of facilities within the study network. This data is used to calculate a volume to capacity (V/C) ratio. The V/C ratio values that define the LOS thresholds vary depending on factors such as the type of terrain traversed and the percent of the road where passing is prohibited. As a V/C ratio reaches 1.0, congestion increases. The V/C ratios for traffic in various network years are presented in the following table. Any facilities that have a V/C ratio of 0.8 or above are considered congested.

DEVELOPMENT OF REGIONAL IMPACT <u>REVIEW REPORT</u>

V/C Ratios

V/C Rati	OS							1					
		AM					PM						
			Volume			V/C			Volume	-	V/C		
	Lns/dir.	Total	SB/EB	NB/WB	Total	SB/EB	NB/WB	Total	SB/EB	NB/WB	Total	SB/EB	NB/WB
					I-85 NB	On-Ramp	at Lenox	Road					
2005	1	4,270	0	4,270	0.71	0	0.71	6,820	0	6,820	1.14	0	1.14
2010	1	2,650	0	2,650	0.41	0	0.41	4,720	0	4,720	0.74	0	0.74
2025	1	3,380	0	3,380	0.53	0	0.53	6,150	0	6,150	0.96	0	0.96
% Change 2005-2010		-37.9%	0.0%	-37.9%	-42.3%	0.0%	-42.3%	-30.8%	0.0%	-30.8%	-35.1%	0.0%	-35.1%
% Change 2010-2025		27.5%	0.0%	27.5%	29.3%	0.0%	29.3%	30.3%	0.0%	30.3%	29.7%	0.0%	29.7%
% Change 2005-2025		-20.8%	0.0%	-20.8%	-25.4%	0.0%	-25.4%	-9.8%	0.0%	-9.8%	-15.8%	0.0%	-15.8%
				0		etween Sh							
2005	2	7,220	3,510	3,710	0.69	0.67	0.71	10,320	5,060	5,260	0.99	0.97	1.01
2010	2	7,810	3,340	4,470	0.75	0.64	0.86	10,500	4,930	5,570	1.01	0.95	1.07
2025	2	8,080	3,530	4,550	0.78	0.68	0.87	10,610	5,050	5,560	1.02	0.97	1.07
% Change 2005-2010		8.2%	-4.8%	20.5%	8.7%	-4.5%	21.1%	1.7%	-2.6%	5.9%	2.0%	-2.1%	5.9%
% Change 2010-2025		3.5%	5.7%	1.8%	3.3%	6.3%	1.2%	1.0%	2.4%	-0.2%	1.0%	2.1%	0.0%
% Change 2005-2025		11.9%	0.6%	22.6%	12.3%	1.5%	22.5%	2.8%	-0.2%	5.7%	3.0%	0.0%	5.9%
						Road at		-					
2005	1	2,600	1,160	1,440	0.59	0.53	0.65	3,890	2,130	1,760	0.89	0.97	0.80
2010 2025	1	2,840 3,000	1,150	1,690	0.65	0.52	0.77	3,800	2,030	1,770	0.86	0.92	0.80
2025 % Change 2005-2010	1	9.2%	1,280	1,720 17.4%	0.68 9.3%	- 1.9%	0.78 18.5%	3,870 -2.3%	2,060 - 4.7%	1,810 0.6%	0.88	0.94 -5.2%	0.82
2005-2010 % Change 2010-2025		5.6%	11.3%	1.8%	5.4%	11.5%	1.3%	1.8%	1.5%	2.3%	2.3%	2.2%	2.5%
% Change 2005-2025		15.4%	10.3%	19.4%	15.3%	9.4%	20.0%	-0.5%	-3.3%	2.8%	-0.6%	-3.1%	2.5%
				Lindbe	rgh Drive	(West of	Cheshire	Bridge R	oad)				
2005	1	2,770	1,260	1,510	0.63	0.57	0.69	3,860	2,100	1,760	0.88	0.95	0.80
2010	1	2,850	1,360	1,490	0.65	0.62	0.68	3,600	1,970	1,630	0.82	0.89	0.74
2025	1	3,030	1,570	1,460	0.69	0.71	0.67	3,920	2,130	1,790	0.89	0.97	0.81
% Change 2005-2010		2.9%	7.9%	-1.3%	3.2%	8.8%	-1.4%	-6.7%	-6.2%	-7.4%	-6.9%	-6.3%	-7.5%
% Change 2010-2025		6.3%	15.4%	-2.0%	6.2%	14.5%	-1.5%	8.9%	8.1%	9.8%	9.2%	9.0%	9.5%
% Change 2005-2025		9.4%	24.6%	-3.3%	9.5%	24.6%	-2.9%	1.6%	1.4%	1.7%	1.7%	2.1%	1.3%
						ge Road S					0.57	0	0
2005	2	5,840	2,830	3,010	0.56	0.54	0.58	8,810	4,290	4,520	0.85	0.83	0.87
2010	2	6,760	3,020	3,740	0.65	0.58	0.72	9,130	4,280	4,850	0.88	0.82	0.93
2025 % Change 2005-2010	2	7,290 15.8%	3,410 6.7%	3,880 24.3%	0.70 16.1%	0.65 7.4%	0.75 24.1%	9,620 3.6%	4,600	5,020 7.3%	0.93 2.9%	0.89 -1.2%	0.97 6.9%
% Change 2010-2025		7.8%	12.9%	3.7%	7.7%	12.1%	4.2%	5.4%	7.5%	3.5%	6.3%	8.5%	4.3%
% Change 2005-2025		24.8%	20.5%	28.9%	25.0%	20.4%	29.3%	9.2%	7.2%	11.1%	9.4%	7.2%	11.5%

Preliminary Report:	July 26, 2004	DEVELOPMENT OF REGIONAL IMPACT	Project:	The Reserve at Cranbrook #614
Final Report	August 25,	<u>Review Report</u>	Comments	August 9, 2004
Due:	2004		Due By:	-

For the V/C ratio table, the data is based on 2005, 2010 and 2025 A.M./P.M. peak volume data generated from ARC's travel demand model for the 2025 RTP Limited Update and FY 2003-2005 TIP, adopted in October 2002. The demand model incorporates lane addition improvements and updates to the network as appropriate. As the life of the RTP progresses, volume and/or V/C ratio data may appear inconsistent due to (1) effect of implementation of nearby new or expanded facilities or (2) impact of socio-economic data on facility types.

What transportation improvements are under construction or planned for the Region that would affect or be affected by the proposed project? What is the status of these improvements (long or short range or other)?

2003-2005 TIP*

ARC Number	Route	Type of Improvement	Scheduled Completion Year
AT-185	Cheshire Bridge Road at Lindbergh Drive	Roadway Operations	2005
AT-AR-BP138	Lindbergh Drive Transit Oriented Sidewalks from Peachtree Street to Cheshire Bridge Road	Pedestrian Facility	2004

2025 RTP Limited Update*

ARC Number	Route	Type of Improvement	Scheduled Completion Year
N/A	N/A	N/A	N/A

*The ARC Board adopted the 2025 RTP Limited Update and FY 2003-2005 TIP in October 2002. USDOT approved in January 2003

Impacts of The Reserve at Cranbrook: What are the recommended transportation improvements based on the traffic study done by the applicant?

According to the findings, there will be some capacity deficiencies as a result of future year **background** traffic. The transportation consultant has made recommendations or indicated requirements for improvements to be carried out in order to upgrade the existing level of service. The required improvements are as follows for Buford Highway and Lenox Road:

- Addition of pavement on the eastbound receiving lanes on Buford Highway to allow significant volume of northbound right-turns to operate under a free-flow condition
- Addition of second westbound left-turn lane from Buford Highway onto Lenox Road; signalization phasing upgraded to allow protected only left-turns
- Addition of westbound right turn lane on Buford Highway
- Addition of a second southbound left-turn lane from Lenox Road onto eastbound Buford Highway; upgrade signalization phasing to allow protected-only left-turns
- Addition of third through lane on northbound Lenox Road
- Addition of third through lane on eastbound Buford Highway
- Addition of third westbound left-turn lane on Buford Highway
- Addition of third southbound through lane on Lenox Road



According to the findings, there will be some capacity deficiencies as a result of future year **total** traffic. The transportation consultant has made recommendations or indicated requirements for improvements to be carried out in order to upgrade the existing level of service. The required improvements are as follows:

Buford Highway at Lenox Road

- Addition of pavement on eastbound receiving lanes on Buford Highway to allow significant volume of northbound right-turns to operate under a free-flow condition
- Addition of second westbound left-turn lane from Buford Highway onto Lenox Road; signalization phasing upgraded to allow protected only left-turns
- Addition of westbound right-turn lane on Buford Highway
- Addition of second southbound left-turn lane from Lenox Road onto eastbound Buford Highway; signalization phasing upgraded to allow protected only left-turns
- Addition of third through lane on northbound Lenox Road
- Addition of third through lane on eastbound Buford Highway
- Addition of third westbound left-turn lane on Buford Highway
- Addition of third southbound through lane on Lenox Road

Cheshire Bridge Road at Sheridan Road

• Addition of westbound left-turn lane from Sheridan Road to Cheshire Bridge Road

Cheshire Bridge Road at Lindbergh Drive/LaVista Road

• Modification of signal phasing to provide westbound permissive-plus-overlap phasing for right-turn movement

LaVista Road at Cheshire Square/Site Driveway

- Re-striping of two-way left turn lane to provide westbound dedicated left-turn lane into The Reserve at Cranbrook
- Signlaization of intersection; however, additional volume data required to determine if signal warranted

LaVista Road at Eastern Site Driveway

• Signalization of intersection; however, peak hour volumes indicates that volume warrants likely would not be met.

Will the proposed project be located in a rapid transit station area? If yes, how will the proposed project enhance or be enhanced by the rapid transit system?

The proposed development is not immediately located in the direct vicinity of a rapid transit station area. However, access to the Lindbergh MARTA Rail Station is provided via several MARTA bus routes.

Is the site served by transit? If so, describe type and level of service.

Yes, the site is currently served by a number of transit routes. MARTA Bus Route 6 originates from the Lindbergh MARTA Station and runs via LaVista Road to the Emory University area. Headways



average between 20 to 40 minutes. MARTA Bus Route 27 also originates from the Lindbergh MARTA Station and runs via LaVista Road to the North Avenue MARTA Station in Midtown. Headways for Route 27 varies from 20 minutes to 45 minutes. MARTA Bus Route 30 offers service from the Lindbergh MARTA Station via LaVista Road with service terminating at Northlake Mall. Headways average about every 45 minutes. MARTA Bus Route 33 also offers service from the Lindbergh Station via LaVista and Briarcliff to the Chamblee MARTA Rail Station. Headways range from every 30 minutes during the peak periods and 50 minutes during off-peak hours.

Are there plans to provide or expand transit service in the vicinity of the proposed project?

There are no proposed enhancements scheduled or proposed at this time.

What transportation demand management strategies does the developer propose (carpool, flex-time, transit subsidy, etc.)?

None proposed.

The development **PASSES** the ARC's Air Quality Benchmark test.

Air Quality Impacts/Mitigation (based on ARC strategies)	Type Yes below if taking the credit or blank if not	Credits	Total
Density Target levels			
Where Residential is dominant, >15 units/ac	Yes	6%	6%
Mixed Use Targets (w/sidewalks)			
Where Residential is dominant, 10% Retail or 10% Office	Yes	4%	
Proximity to Public Transportation			
w/in 1/4 mile of Bus Stop (CCT, MARTA, Other)	Yes	3%	3%
Bicycle or Pedestrian facilities within			
the site <u>(choose one)</u>			
Bike/ped networks connecting to land uses			
within and adjoining the site	Yes	4%	4%
Total Calculated ARC Air Quality		470/	4 70/
Credits (15 % reduction required)		17%	17%

What are the conclusions of this review? Is the transportation system (existing and planned) capable of accommodating these trips?

The Reserve at Cranbrook is a development that is not overwhelming in nature. The inclusion of retail within any proposed development is a generator for more traffic. However, with this case, the possibility may not be serious. The roadway networks within the vicinity of the proposed site have long suffered from heavy congestion resulting in long travel times. The volume to capacity ratio table in this report shows how congested certain roadways can be during the AM and PM peak periods. Unfortunately, the numbers indicate that traffic will get worse in later years beyond The Reserve at



Preliminary Report:	July 26, 2004	DEVELOPMENT OF REGIONAL IMPACT	Project:	The Reserve at Cranbrook #614
Final Report Due:	August 25, 2004	<u>Review Report</u>	Comments Due Bv:	August 9, 2004

Cranbrook's proposed build-out year. The consultant has stated a number of required improvements based on their analysis to enhance any networks below the LOS D standard. Unless significant improvements to traffic flow are made or alternate modes of transportation are encouraged, the area will continue to see even more increases in volumes of traffic.

INFRASTRUCTURE Wastewater and Sewage

Wastewater is estimated at 0.303 MGD based on information submitted for the review.

Which facility will treat wastewater from the project?

Information submitted with the review state that the City of Atlanta will provide wastewater treatment for the proposed development specifically the South River Facility.

What is the current permitted capacity and average annual flow to this facility?

The capacity of the South River Facility is listed below:

PERMITTED CAPACITY MMF, MGD 1	DESIGN CAPACITY MMF, MGD	2001 MMF, MGD	2008 MMF, MGD	2008 CAPACITY AVAILABLE +/-, MGD	PLANNED EXPANSION	REMARKS
48	54	37	45	3	None. Plan before EPD to permit plant at design capcity consistent with draft Chattahoochee River Model.	Existing Consent Decree with the U.S. ECPA and Georgia EPD require CSO and SSO improvements throughout City of Atlanta wastewater system by 2007 and 2014, respectively.

MMF: Maximum Monthly Flow. Mgd: million of gallons per day.

¹ Source: Metropolitan North Georgia Water Planning District SHORT-TERM WASTEWATER CAPACITY PLAN, August 2002.

What other major developments will be served by the plant serving this project?

ARC has reviewed a number of major developments that will be served by this plant.



How much water will the proposed project demand?

Water demand also is estimated at 0.303 MGD based on information submitted for the review.

How will the proposed project's demand for water impact the water supply or treatment facilities of the jurisdiction providing the service?

Information submitted with the review suggests that there is sufficient water supply capacity available for the proposed project.

INFRASTRUCTURE Solid Waste

How much solid waste will be generated by the project? Where will this waste be disposed?

Information submitted with the review 325 tons of solid waste per year and the waste will be disposed of in the City of Atlanta.

Other than adding to a serious regional solid waste disposal problem, will the project create any unusual waste handling or disposal problems?

No.

Are there any provisions for recycling this project's solid waste.

None stated.

INFRASTRUCTURE

Other facilities

According to information gained in the review process, will there be any unusual intergovernmental impacts on:

- Levels of governmental services?
- Administrative facilities?
- · Schools?
- Libraries or cultural facilities?
- Fire, police, or EMS?
- Other government facilities?



• Other community services/resources (day care, health care, low income, non-English speaking, elderly, etc.)?

The proposed development is within half a mile of the Briar Vista Elementary School, 1.5 mikes of the from the Kittredge Magnet Elementary School, Open Campus High School, and Margaret Harris Special Education High School. The City of Atlanta Police Department Zone 2 Precinct is within a mile of the site, as well as the Atlanta Bureau Fire Station 29.

AGING

Does the development address population needs by age?

To be determined during the review.

HOUSING

Will the proposed project create a demand for additional housing?

No, the project will replace 203 apartment units with 480 apartment and condominium units.

Will the proposed project provide housing opportunities close to existing employment centers?

Yes, once developed, this project will provide housing and employment to the City of Atlanta. The proposed development is surrounding by existing development. City of Atlanta's employment districts are within a few miles of the site.

Is there housing accessible to the project in all price ranges demanded?

The site proposed for the development is located in Census Tracts 92. This tract had a 12.8 percent increase in number of housing units from 2000 to 2003, according to ARC's Population and Housing Report. The report shows that 42 percent of the housing units are single-family, compared to 69 percent for the region; thus indicating a variety of housing options around the development area.

Is it likely or unlikely that potential employees of the proposed project will be able to find affordable* housing?

Likely, assuming the development is approved with multiple price ranges of housing.

* Defined as 30 percent of the income of a family making 80 percent of the median income of the Region – FY 2000 median income of \$51,649 for family of 4 in Georgia.

Your DRI ID NUMBER for this submission is: 614 Use this number when filling out a DRI REVIEW REQUEST. Submitted on: 7/9/2004 11:42:29 AM

DEVELOPMENT OF REGIONAL IMPACT Fulton County Initial DRI Information (Form1b)

This form is intended for use by local governments within the Metropolitan Region Tier that are also within the jurisdiction of the Georgia Regional Transportation Authority (GRTA). The form is to be completed by the city or county government for submission to your Regional Development Center (RDC), GRTA and DCA. This form provides basic project information that will allow the RDC to determine if the project appears to meet or exceed applicable DRI thresholds. Local governments should refer to both the Rules for the DRI Process 110-12-3 and the DRI Tiers and Thresholds established by DCA.

Local Government Information

Submitting Local Government:	City of Atlanta
*Individual completing form and Mailing Address:	Nina E. Gentry 55 Trinity Ave. SW Suite 3350 Atlanta, GA 30303
Telephone:	404.330.6722
Fax:	404.658.7491
E-mail (only one) :	ngentry@atlantaga.gov

*Note: The local government representative completing this form is responsible for the accuracy of the information contained herein. If a project is to be located in more than one jurisdiction and, in total, the project meets or exceeds a DRI threshold, the local government in which the largest portion of the project is to be located is responsible for initiating the DRI review process.

Proposed Project Information				
Name of Proposed Project:	Reserve at Cranb	rook (a.k.a. Reserve at Cheshire B	ridge)	
Development Type	Des	cription of Project	Thresholds	
Mixed Use	Redevelopment of existing 203-unit apartment development to consist of 620000 s.f. with 480 residential units and approx. 60000 s.f. of neighborhood oriented retail		View Thresholds	
Developer / Applicant and Mailing Address:	Developer / Applicant and Mailing Address:		Lavista Realty Partners, LLC Suite 770 3455 Peachtree Road Atlanta GA 30326	
Telephone:		404.591.2491		
Fax:		404.591.2901		
Email:		bcurran@goarp.com		
Name of property owner(s) if different from developer/ applicant:		Cranbrook Associates, L.P.		
Provide Land-Lot-District Number:		Land Lot 5, 17th District		
What are the principal streets or roads providing vehicular access to the site?		Lavista Road		
Provide name of nearest street(s) or intersection:		Cheshire Bridge Road & Lavista Road		
Provide geographic coordinates (latitude/longitude) of the center of the proposed project (optional):				
If available, provide a link to a website providing a general location map of the proposed project (optional). (http://www.mapquest.com or http://www.mapblast.com are helpful sites to use.):				
Is the proposed project entirely located within your local government's jurisdiction?		Y		

	·
If yes, how close is the boundary of the nearest other local government?	On the Dekalb County line
If no, provide the following information:	
In what additional jurisdictions is the project located?	
In which jurisdiction is the majority of the project located? (give percent of project)	Name: (NOTE: This local government is responsible for initiating the DRI review process.)
	Percent of Project:
Is the current proposal a continuation or expansion of a previous DRI?	N
	Name:
If yes, provide the following information (where applicable):	Project ID:
	App #:
The initial action being requested of the local government by the applicant is:	Rezoning
What is the name of the water supplier for this site?	City of Atlanta
What is the name of the wastewater treatment supplier for this site?	City of Atlanta
Is this project a phase or part of a larger overall project?	N
If yes, what percent of the overall project does this project/ phase represent?	
Estimated Completion Dates:	This project/phase: Overall project: December 2006

Local Government Comprehensive Plan

Is the development consistent with the local government's comprehensive plan, including the Future Land Use Map?	Y
If no, does the local government intend to amend the plan/map to account for this development?	
If amendments are needed, when will the plan/map be amended?	

Service Delivery Strategy

Is all local service provision consistent with the countywide Service Delivery Strategy?

If no, when will required amendments to the countywide Service Delivery Strategy be complete?

Land Transportation Improvements

Are land transportation or access improvements planned or needed to support the proposed project?	N
If yes, how have these improvements been identified:	
Included in local government Comprehensive Plan or Short Term Work Program?	Y
Included in other local government plans (e.g. SPLOST/LOST Projects, etc.)?	
Included in an official Transportation Improvement Plan (TIP)?	Y
Developer/Applicant has identified needed improvements?	
Other (Please Describe): Traffic study is in progress to determine if additional capacity improvements are necessary. TIP includes left turn capacity improvements at intersection of Lavista Road and Cheshire Bridge Road	

Submitted on: 7/21/2004 3:21:42 PM

DEVELOPMENT OF REGIONAL IMPACT DRI Review Initiation Request (Form2a)

Local Government Information		
Submitting Local Government:	City of Atlanta	
Individual completing form:	Nina E. Gentry	
Telephone:	404.330.6722	
Fax:	404.658.7491	
Email (only one):	ngentry@atlantaga.gov	

	Proposed Project Information
Name of Proposed Project:	Reserve at Cranbrook (a.k.a. Reserve at Cheshire Bridge)
DRI ID Number:	614
Developer/Applicant:	Atlantic Realty Partners
Telephone:	404.591.2900
Fax:	404.591.2901
Email(s):	bcurran@goarp.com

DRI Review Process

Has the RDC identified any additional information required in order to proceed with the official regional review process? (If no, proceed to Economic Impacts.)

If yes, has that additional information been provided to your RDC and, if applicable, GRTA?

If no, the official review process can not start until this additional information is provided.

Economic Impacts

Estimated Value at Build-Out:	\$65,000,000
Estimated annual local tax revenues (i.e., property tax, sales tax) likely to be generated by the proposed development:	\$1,000,000
Is the regional work force sufficient to fill the demand created by the proposed project?	Υ

If the development will displace any existing uses, please describe (using number of units, square feet., etc): 203 existing apartment units

Community Facilities Impacts

Water Supply

Name of water supply provider for this site:City of AtlantaWhat is the estimated water supply demand to be generated by the project, measured in Millions of Gallons Per Day
(MGD)?0.303 MGDIs sufficient water supply capacity available to serve the proposed project?YIf no, are there any current plans to expand existing water supply capacity?IIf there are plans to expand the existing water supply capacity, briefly describe below:IIf water line extension is required to serve this project, how much additional line (in miles) will be required?IWastewater Disposal

Name of wastewater treatment provider for this site:

City of Atlanta

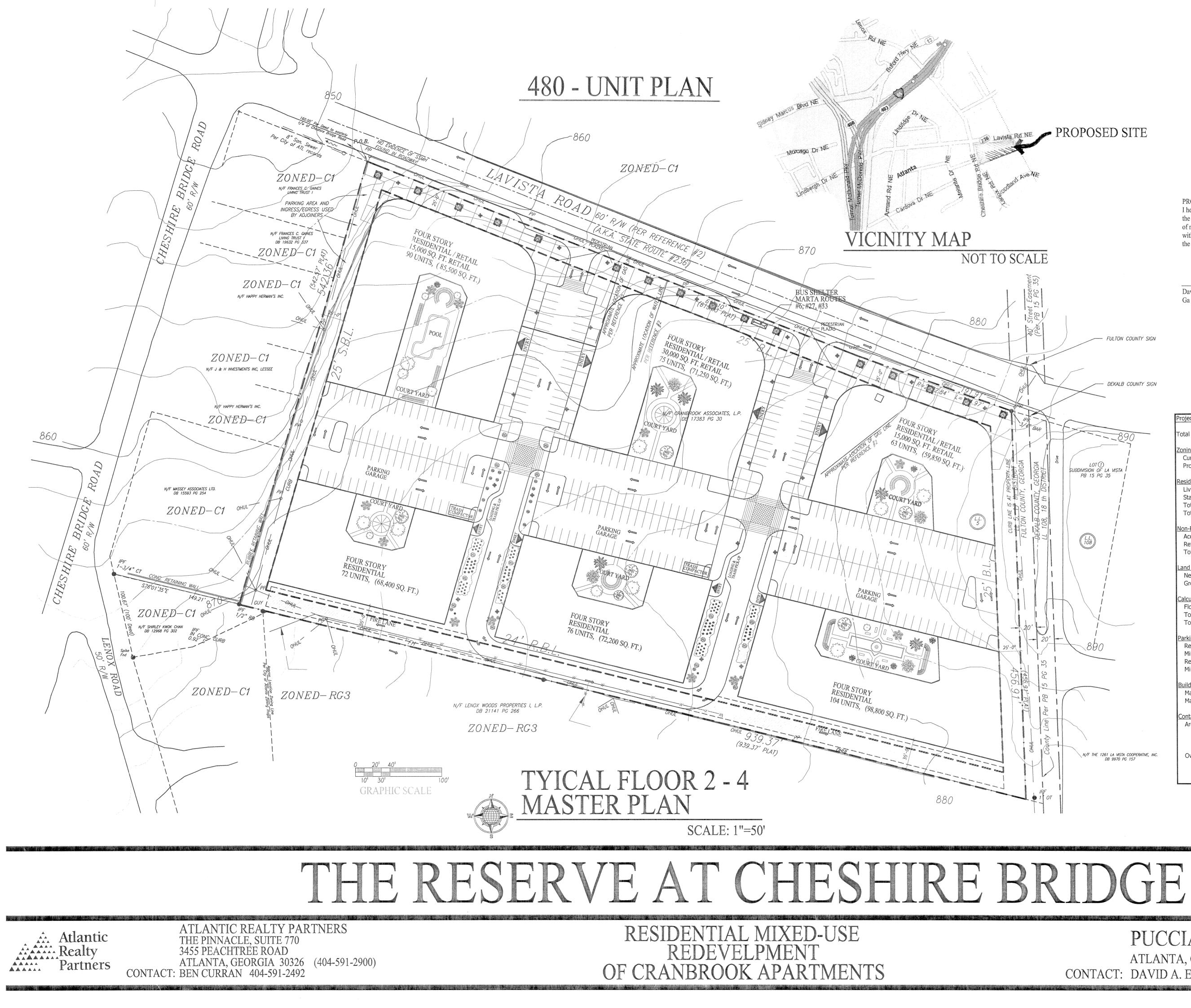
DRI Record

What is the estimated sewage flow to be generated by the project, measured in Millions of Gallons Per Day (MGD)? 0.303 N	MGD
Is sufficient wastewater treatment capacity available to serve this proposed project? Y	
If no, are there any current plans to expand existing wastewater treatment capacity?	
If there are plans to expand existing wastewater treatment capacity, briefly describe below:	
If sewer line extension is required to serve this project, how much additional line (in miles) will be required?	
Land Transportation	
How much traffic volume is expected to be generated by the proposed development, in peak hour vehicle trips per day? (If on an alternative measure of volume is available, please provide.)	nly
Has a traffic study been performed to determine whether or not transportation or access improvements will be needed to serv this project?	′ ^e Y
If yes, has a copy of the study been provided to the local government?	Y
If transportation improvements are needed to serve this project, please describe below: Please refer to June 2004 traffic study	
Solid Waste Disposal	
How much solid waste is the project expected to generate annually (in tons)?	325
Is sufficient landfill capacity available to serve this proposed project?	Y
If no, are there any current plans to expand existing landfill capacity?	
If there are plans to expand existing landfill capacity, briefly describe below:	
Will any hazardous waste be generated by the development? If yes, please explain below:	N
Stormwater Management	
What percentage of the site is projected to be impervious surface once the proposed development has been constructed?	75%
Is the site located in a water supply watershed?	N
If yes, list the watershed(s) name(s) below:	
Describe any measures proposed (such as buffers, detention or retention ponds, pervious parking areas) to mitigate the proje impacts on stormwater management: This project will meet all detention/retention requirements of the City of Atlanta	ect's
Environmental Quality	
Is the development located within, or likely to affect any of the following:	
1. Water supply watersheds?	N
2. Significant groundwater recharge areas?	N
3. Wetlands?	
	N
4. Protected mountains?	N N
4. Protected mountains?	N

Is the development located within, or likely to affect any of the following:

DRI Record

1. Floodplains?	N
2. Historic resources?	N
3. Other environmentally sensitive resources?	N
If you answered yes to any question 1-3 above, describe how the identified resource(s) may be affected below:	



Lavista Rd NE PROPOSED SITE


- FULTON COUNTY SIGN

- DEKALB COUNTY SIGN

LOT () SUBDIVISION OF LA VISTA | PB 15 PG 35 |

PROFESSIONAL CERTIFICATION

I hearby certify thta I am familiar with the Zoning Ordinace of the City of Atlanta, as ammended. I further certify that to the best of my knowledge and ability, these plans are accurate and comply with the district and general regulations of the Zoning Ordiance of



Project Information 9.65 acres Total Acreage Zoning Classification RG3 Current PD-MU Proposed Residential Square Footage 456,000 sq. ft. Living Units: 480 units x 950 square foot average <u>9,600</u> sq. ft. Stairwells: 6x2x400x4 465,600 sq. ft. Total Residential Square Footage 480 units Total Residential Units Non-Residential Square Footage 6,000 sq. ft. Accessory Space <u>60,000</u> sq. ft. 66,000 sq. ft. Retail Space Total Non-Residential Square Footage Land Area Net Land Area (Boundary) 420,265 sq. ft. 444,586 sq. ft. Gross Land Area (includes 50% of ROW) <u>Calculations</u> 1.047 Floor Area Ratio (475,100/444,586) 176,594 sq. ft. Total Open Space 133,910 sq. ft. Total Usable Space Parking 720 spaces Residential spaces @ 1.5/unit Minimum spaces required @ 0.83/unit 398 spaces Retail spaces @ 3/1,000 sq. ft. 195 spaces Minimum spaces required @ 1/400 sq. ft. 150 spaces Building Information 60 feet Maximum Building Height Maximum Stories 4 stories Contact Information Architect: Pucciano & English, Architects Contact: David English, Architect Phone: 770-457-0623 Atlantic Realty Partners, Inc. Owner: Contact: Ben Curran, Director of Development Phone: 404-591-2492

N/F THE 1261 LA VISTA COOPERATIVE, INC. DB 9970 PG 157

PUCCIANO & ENGLISH, ARCHITECTS ATLANTA, GEORGIA

CONTACT: DAVID A. ENGLISH 770-457-0623

APRIL 26, 2004 REV. 1 JUNE 25, 2004