

REGIONAL REVIEW FINDING

Atlanta Regional Commission • 40 Courtland Street NE, Atlanta, Georgia 30303 • ph: 404.463.3100 • fax:404.463.3105 • www.atlantaregional.com

DATE: April 10, 2017 **ARC Review Code**: R1703211

TO: Mayor Kasim Reed, City of Atlanta

ATTN TO: Monique Forte, Urban Planner III, Office of Mobility

FROM: Douglas R. Hooker, Executive Director, ARC RE: Development of Regional Impact Review

Digital signature Original on file

) ragh R. Stoke

The Atlanta Regional Commission (ARC) has completed a regional review of the following Development of Regional Impact (DRI). ARC reviewed the DRI with regard to its relationship to regional plans, goals and policies – and impacts it may have on the activities, plans, goals and policies of other local jurisdictions as well as state, federal and other agencies. This final report does not address whether the DRI is or is not in the best interest of the local government.

Name of Proposal: 1105 West Peachtree (DRI 2659)
Submitting Local Government: City of Atlanta

Review Type: Development of Regional Impact Date Opened: March 21, 2017 Date Closed: April 10, 2017

<u>Description</u>: This DRI is located in the City of Atlanta on approximately 156,837 square-foot lot bounded by West Peachtree Street, 12th Street, Peachtree Walk and 13th Street. The proposed project consists of one 946,759-SF building containing approximately 686,230 SF of office space, a 156-room hotel, 65 apartments and 16,688 SF of retail space. The DRI review trigger for this development is a Special Administrative Permit application. The planned build-out of this DRI is 2019.

<u>Comments:</u> According to the ARC Unified Growth Policy Map (UGPM), a component of The Atlanta Region's Plan, this DRI is located in the Region Core area of the region, as well as a Regional Center. ARC's Regional Development Guide (RDG) details recommended policies for areas on the UGPM. General information and policy recommendations for the Region Core and Regional Centers are listed at the bottom of this report.

This DRI appears to manifest many aspects of regional policy in that it supports the existing Midtown LCI plan; converts an underutilized site to an infill, urban, mixed-use development with a significant housing component in a maturing LCI area; supports transit use/ridership given its proximity to MARTA rail and bus routes; adds ground floor retail and pedestrian amenities; and supports bicycle use by providing 50 bicycle parking spaces. These characteristics collectively offer the potential for site residents to work and shop on site, and for workers and visitors to park once or arrive via alternative transportation modes and conduct multiple trips on foot.

Along these lines, care should be taken to ensure that the development promotes a functional, safe, clearly marked and comfortable pedestrian experience on all streets, paths and parking areas. This includes the project's 13th Street frontage, where pedestrians will have to navigate three curb cuts (Driveways 2, 3 and 4) and associated vehicular traffic within a short segment of one block. It also includes the project's West Peachtree Street frontage where cyclists in the planned West Peachtree Street bike lane will have to cross Driveway 1 and associated vehicular traffic. The development team is also encouraged to ensure that end-of-trip facilities (bicycle racks, etc.) are provided for residents, workers and visitors at key locations throughout the site. In general, the project proposes significant pedestrian amenities on all frontages.

The intensity of this proposed project generally aligns with the RDG's recommended range of densities and building heights in the Region Core.

The proposed development is located in the Midtown Atlanta LCI study area and is generally consistent with the study's recommendations. The development team should continue to work in close collaboration with

Midtown Alliance and the City of Atlanta to ensure that the project, as constructed, is consistent with the recommendations of the LCI plan.

Additional comments are included in this report.

Further to the above, the Region Core is the densest part of the Atlanta region. Connected with transit, this area is the most walkable area of metro Atlanta, and redevelopment is the main driver of growth. The Region Core and Regional Employment Corridor areas together contain 26 percent of the 10-county region's jobs and eight percent of the region's population. Regional policy recommendations for the Region Core include:

- Continue to invest in the Livable Centers Initiative (LCI) program to assist local governments in center planning and infrastructure.
- Prioritize preservation of existing transit while increasing frequency and availability of transit options.
- Encourage compact infill development, redevelopment and adaptive reuse.
- Create a range of housing options to accommodate all sectors of the workforce.
- Encourage active, ground floor, pedestrian-scale design, and pedestrian amenities, in new development and the redevelopment of existing sites.

Further to the above, Regional Centers are metro Atlanta's centers for employment, shopping and entertainment. These centers should be connected to the regional transportation network with existing or planned high-capacity transit service. In most cases, these centers have a jobs-housing imbalance, so housing options should be expanded within their boundaries, especially around existing or planned transit. Regional policy recommendations for Regional Centers include:

- Prioritize preservation, expansion and access to existing and planned transit systems and improve the quality and aesthetics of existing facilities.
- Incorporate appropriate end-of-trip facilities, such as bicycle racks and showers/locker rooms, within new and existing development.
- Enhance mobility and accessibility for all by creating Complete Streets that accommodate all modes of transportation.
- Encourage active ground floor, pedestrian-scale design and pedestrian amenities in new development and redevelopment of existing sites.
- Work toward improving the jobs-housing imbalance in Regional Centers and promote housing options to accommodate multiple household sizes and price points in close proximity to jobs.
- Use alternative designs and materials to minimize impervious surfaces to the greatest possible extent.

THE FOLLOWING LOCAL GOVERNMENTS AND AGENCIES RECEIVED NOTICE OF THIS REVIEW:

ARC COMMUNITY DEVELOPMENT
ARC RESEARCH & ANALYTICS
GEORGIA DEPARTMENT OF TRANSPORTATION
MIDTOWN ALLIANCE

ARC TRANSPORTATION ACCESS & MOBILITY
GEORGIA DEPARTMENT OF COMMUNITY AFFAIRS
GEORGIA REGIONAL TRANSPORTATION AUTHORITY

ARC NATURAL RESOURCES
GEORGIA DEPARTMENT OF NATURAL RESOURCES
METROPOLITAN ATLANTA RAPID TRANSIT AUTHORITY

If you have any questions regarding this review, please contact Andrew Smith at (404) 463-5581 or <u>asmith@atlantaregional.com</u>. This finding will be published to the ARC review website located at http://www.atlantaregional.com/land-use/planreviews.

Andrew Smith

From: Weiss, Megan J < MWeiss@dot.ga.gov> **Sent:** Wednesday, March 22, 2017 10:59 AM

To: Andrew Smith

Cc: Mertz, Kaycee; Fowler, Matthew

Subject: RE: ARC DRI Review Notification: 1105 West Peachtree (DRI 2659)

Andrew.

GDOT Planning has reviewed the 1105 West Peachtree DRI Preliminary report and show no additional GDOT projects, other than those already mentioned in the report. For further information that may be needed concerning this review, please contact Megan Weiss at 404-631-1779 or mweiss@dot.ga.gov.

Megan Weiss, AICP Transportation Planner II Georgia Department of Transportation Office of Planning-5th Floor P:404-631-1779 E:mweiss@dot.ga.gov

From: Andrew Smith [mailto:ASmith@atlantaregional.com]

Sent: Tuesday, March 21, 2017 5:49 PM

To: VanDyke, Cindy; Fowler, Matthew; Zahul, Kathy; Weiss, Megan J; Comer, Carol; Hood, Alan C.; Regis, Edlin; Woods, Chris N.; Johnson, Lankston; Boone, Eric; Humphrey, James; Annie Gillespie; Parker Martin; 'DRI@grta.org'; 'Jon West'; jud.turner@gaepd.org; Greg Floyd (gfloyd@itsmarta.com); Charletta Wilson Jacks (cjacks@atlantaga.gov); Forte, Monique B.; KSmith-Davids@AtlantaGa.Gov; kevin@midtownATL.com; dan@midtownATL.com; mark@midtownatl.com; Steve Baile (SBaile@seligenterprises.com); Bonnie Dean (bdean@seligenterprises.com); Jeremiah Phillips (jphillips@eberly.net); Jenn Wilson; Dan Joy; 08-050 12th and Midtown Block F; Ron Gill; Randy Parker; jkarnowski@calyxengineers.com

Cc: Community Development; Mike Alexander; David Haynes; Haley Berry; Marquitrice Mangham; Jim Santo; Jim Skinner

Subject: ARC DRI Review Notification: 1105 West Peachtree (DRI 2659)

Development of Regional Impact (DRI) – Request for Comments

This e-mail serves as notice that the Atlanta Regional Commission (ARC) has begun a Development of Regional Impact (DRI) review for **1105 West Peachtree (DRI 2659)**.

This DRI is located in the City of Atlanta on approximately 156,837 square-foot lot bounded by West Peachtree Street, 12th Street, Peachtree Walk and 13th Street. The proposed project consists of one 946,759-SF building containing approximately 686,230 SF of office space, a 156-room hotel, 65 apartments and 16,688 SF of retail space. The DRI review trigger for this development is a Special Administrative Permit application. The planned build-out of this DRI is 2019.

As a representative of a nearby local government or potentially affected party, we request that you or your staff review the attached Preliminary Report and provide any comments to ARC on or before **April 5, 2017.**

You may also view the Preliminary Report and other project information by visiting the <u>ARC Plan Reviews webpage</u> and searching for "1105 West Peachtree" in the field at the bottom of the page. The report and other information will be permanently available online as of tomorrow, March 22.

Date Opened: March 21, 2017

Deadline for Comments: April 5, 2017

Date to Close: April 10, 2017

For more information regarding the DRI process or other DRIs reviewed by ARC, please visit the ARC DRI webpage.

Regards,

Andrew Smith
Senior Planner, Community Development Division

Atlanta Regional Commission regional impact + local relevance

40 Courtland Street, NE Atlanta, Georgia 30303-2538

P | 404.463.5581 F | 404.463.3254

<u>asmith@atlantaregional.com</u> atlantaregional.com

Pedestrian deaths are surging in Georgia - 206 people were killed while walking in 2015. With pedestrian deaths up 37% in two years, Georgia DOT's SEE & BE SEEN campaign, in partnership with PEDS, aims to make it safer to walk in Georgia. Safety is a shared responsibility. Walkers and drivers: Pay attention. Walkers: make sure you can **SEE & BE SEEN**. Drivers: Slow down (speed kills). Visit www.dot.ga.gov/DS/SafetyOperation/SBS. #ArriveAliveGA

1105 WEST PEACHTREE DRI City of Atlanta Natural Resources Division Review Comments March 14, 2017

The USGS coverage for the area shows no streams on or near the property. The property is in the Peachtree Creek watershed, which is part of the Chattahoochee watershed that is downstream of the Region's water intakes. Therefore it is not in a water supply watershed for the Atlanta Region.

The project is proposed on a site that is currently predominantly impervious surface in an existing, heavily developed urban area and is served by the City of Atlanta stormwater system. During construction, the project should conform to the relevant state and federal erosion and sedimentation control requirements. After construction, if new or upgraded on-site detention is required, the design should include the relevant stormwater management controls (structural and/or nonstructural) in the Georgia Stormwater Management Manual (www.georgiastormwater.com). Where possible, the project should utilize the stormwater better site design concepts included in the Manual.



regional impact + local relevance

Development of Regional Impact

Assessment of Consistency with the Regional Transportation Plan

DRI INFORMATION

DRI Number 2659

DRI Title 1105 West Peachtree

County Fulton County

City (if applicable) Atlanta

Address / Location Northeast Corner of West Peachtree Street and 12th Street

Review Process X EXPEDITED

NON-EXPEDITED

REVIEW INFORMATION

Prepared by ARC Transportation Access and Mobility Division

Staff Lead Marquitrice Mangham

Copied David Haynes

Date March 15, 2017

TRAFFIC STUDY

Prepared by Calyx Engineering

Date March 10, 2017

REGIONAL TRANSPORTATION PLAN PROJECTS

01	Did the traffic analysis incorporate all projects contained in the current version of the fiscally constrained RTP which are within the study area or along major transportation corridors connecting the study area with adjacent jurisdictions?
	XES (provide date of RTP project list used below and the page number of the traffic study where relevant projects are identified)
_	mmed project information from the Atlanta Region's Plan are attached as Appendix D. The traffic is also took into consideration programmed projects of the Midtown Alliance.
	□ NO (provide comments below)

REGIONAL NETWORKS

02. Will the development site be directly served by any roadways identified as Regional Thoroughfares?

A Regional Thoroughfare is a major transportation corridor that serves multiple ways of traveling, including walking, bicycling, driving, and riding transit. It connects people and goods to important places in metropolitan Atlanta. A Regional Thoroughfare's operations should be managed through application of special traffic control strategies and suitable land development guidelines in order to maintain travel efficiency, reliability, and safety for all users. In light of the special function that Regional Thoroughfares serve in supporting cross-regional and interjurisdictional mobility and access, the network receives priority consideration for infrastructure investment in the Metro Atlanta region. Any access points between the development and a Regional Thoroughfare, combined with the development's on-site circulation patterns, must be designed with the goal of preserving the highest possible level of capacity and safety for all users of the roadway.

NO
YES (identify the roadways and existing/proposed access points)

03. Will the development site be directly served by any roadways identified as Regional Truck Routes?

A Regional Truck Route is a freeway, state route or other roadway which serves as a critical link for the movement of goods to, from and within the Region by connecting airports, intermodal/multimodal facilities, distribution and warehousing centers and manufacturing clusters with the rest of the state and nation. These facilities often serve a key mobility and access function for other users as well, including drivers, bicyclists, pedestrians and transit users. A Regional Truck Route's operations should be managed through application of special traffic control strategies and suitable land development guidelines in order to maintain travel efficiency, reliability, and safety for all users. In light of the special function that Regional Truck Routes serve in supporting cross-regional and interjurisdictional mobility and access, the network receives priority consideration for infrastructure investment in the Metro Atlanta region. Any access points between the development and a Regional Truck Route, combined with the development's on-site circulation patterns, must be designed with the goal of preserving the highest possible level of capacity and safety for all users of the roadway.

\boxtimes	NO
	YES (identify the roadways and existing/proposed access points)

04. If the development site is within one mile of an existing rail service, provide information on accessibility conditions.

Access between major developments and transit services provide options for people who cannot or prefer not to drive, expand economic opportunities by better connecting people and jobs, and can help reduce congestion. If a transit service is available nearby, but walking or bicycling between the development site and the nearest station is a challenge, the applicable local government(s) is encouraged to make the route a funding priority for future walking and bicycling infrastructure improvements.

NOT APPLICABLE (neare	est station more than one mile away)
RAIL SERVICE WITHIN O	NE MILE (provide additional information below)
Operator / Rail Line	MARTA, Express Bus service
Nearest Station	Midtown , Arts Center
Distance*	☐ Within or adjacent to the development site (0.10 mile or less)
	0.50 to 1.00 mile
Walking Access*	Sidewalks and crosswalks provide sufficient connectivity
	Sidewalk and crosswalk network is incomplete
	☐ Not applicable (accessing the site by walking is not consistent with the type of development proposed)
	Click here to provide comments.
Bicycling Access*	Dedicated paths, lanes or cycle tracks provide sufficient connectivity
	Low volume and/or low speed streets provide connectivity
	☐ Route follows high volume and/or high speed streets
	☐ Not applicable (accessing the site by bicycling is not consistent with the type of development proposed)
	A bike lane project sponsored by the City of Atlanta and Midtown Alliance is programmed for West Peachtree Street adjacent to the proposed development and has been considered as a part of the analysis. The bike lane is planned to be operational at the time of build out.
Transit Connectivity	Fixed route transit agency bus service available to rail station
	Private shuttle or circulator available to rail station
	■ No services available to rail station
	Not applicable (accessing the site by transit is not consistent with the type of development proposed)
	Marta bus service is available from the Arts Center station a block north of the proposed development site. GRTA bus service is available at West Peachtree and 12th Street.

^{*} Following the most direct feasible walking or bicycling route to the nearest point on the development site

05. If there is currently no rail transit service within one mile of the development site, is nearby rail service planned in the fiscally constrained RTP?

Access between major developments and transit services provide options for people who cannot or prefer not to drive, expand economic opportunities by better connecting people and jobs, and can help reduce traffic congestion. If a transit agency operates within the jurisdiction and expansion plans are being considered in the general vicinity of the development site, the agency should give consideration to how the site can be best served during the evaluation of alignments and station locations. Proactive negotiations with the development team and local government(s) are encouraged to determine whether right-of-way within the site should be identified and protected for potential future service. If direct service to the site is not feasible or cost effective, the transit agency and local government(s) are encouraged to ensure good walking and bicycling access accessibility is provided between the development and the future rail line. These improvements should be considered fundamental components of the overall transit expansion project, with improvements completed concurrent with or prior to the transit service being brought online.

\boxtimes	NOT APPLICABLE (rail service already exists)
	NOT APPLICABLE (accessing the site by transit is not consistent with the type of development proposed)
	NO (no plans exist to provide rail service in the general vicinity)
	YES (provide additional information on the timeframe of the expansion project below)
	CST planned within TIP period
	CST planned within first portion of long range period
	CST planned near end of plan horizon
Click	k hara to provide comments

06. If the development site is within one mile of fixed route bus services (including any privately operated shuttles or circulators open to the general public), provide information on walking and bicycling accessibility conditions.

Access between major developments and transit services provide options for people who cannot or prefer not to drive, expand economic opportunities by better connecting people and jobs, and can help reduce congestion. If a transit service is available nearby, but walking or bicycling between the development site and the nearest station is a challenge, the applicable local government(s) is encouraged to make the connnection a funding priority for future walking and bicycling infrastructure improvements.

	NOT APPLICABLE (neare	st bus, shuttle or circulator stop more than one mile away)
\boxtimes	SERVICE WITHIN ONE M	ILE (provide additional information below)
	Operator(s)	Marta Bus Service, GRTA Bus Service
	Bus Route(s) 1,2,10,26,9	99,100,102,103,411,412,414,423,431,440,441,453,463,476,483
	Distance*	☐ Within or adjacent to the development site (0.10 mile or less)
		0.50 to 1.00 mile
	Walking Access*	Sidewalks and crosswalks provide sufficient connectivity
		☐ Sidewalk and crosswalk network is incomplete
		Not applicable (accessing the site by walking is not consistent with the type of development proposed)
		Marta Bus Station is also located at Art Center Rail Transit Station
	Bicycling Access*	Dedicated paths, lanes or cycle tracks provide sufficient connectivity
		Low volume and/or low speed streets provide sufficient connectivity
		Route uses high volume and/or high speed streets
		Not applicable (accessing the site by bicycling is not consistent with the type of development proposed)
		A bike ped project that includes a designated bike lane along West Peachtree adjacent to the proposed development is currently programmed and underway.

^{*} Following the most direct feasible walking or bicycling route to the nearest point on the development site

07. Does a transit agency which provides rail and/or fixed route bus service operate anywhere within the jurisdiction in which the development site is located?

Access between major developments and transit services provide options for people who cannot or prefer not to drive, expand economic opportunities by better connecting people and jobs, and can help reduce traffic congestion. If a transit agency operates within the jurisdiction and a comprehensive operations plan update is undertaken, the agency should give consideration to serving the site during the evaluation of future routes, bus stops and transfer facilities. If the nature of the development is amenable to access by transit, walking or bicycling, but direct service to the site is not feasible or cost effective, the transit agency and local government(s) should ensure good walking and bicycling access accessibility is provided between the development and any routes within a one mile radius. The applicable local government(s) is encouraged to make these connections a funding priority for future walking and bicycling infrastructure improvements.

	NO
\boxtimes	YES
Yes.	See question 6 above.

08. If the development site is within one mile of an existing multi-use path or trail, provide information on accessibility conditions.

Access between major developments and walking/bicycling facilities provide options for people who cannot or prefer not to drive, expand economic opportunities by better connecting people and jobs, and can help reduce traffic congestion. If connectivity with a regionally significant path or trail is available nearby, but walking or bicycling between the development site and those facilities is a challenge, the applicable local government(s) is encouraged to make the route a funding priority for future walking and bicycling infrastructure improvements.

\boxtimes	NOT APPLICABLE (neares	st path or trail more than one mile away)
	YES (provide additional i	nformation below)
	Name of facility	Click here to provide name of facility.
	Distance	☐ Within or adjacent to development site (0.10 mile or less)
		☐ 0.15 to 0.50 mile
		☐ 0.50 to 1.00 mile
	Walking Access*	☐ Sidewalks and crosswalks provide connectivity
		☐ Sidewalk and crosswalk network is incomplete
		☐ Not applicable (accessing the site by walking is not consistent with the type of development proposed)
		Click here to provide comments.
	Bicycling Access*	☐ Dedicated lanes or cycle tracks provide connectivity
		☐ Low volume and/or low speed streets provide connectivity
		Route uses high volume and/or high speed streets
		☐ Not applicable (accessing the site by bicycling is not consistent with the type of development proposed)
		No multiuse trails are in the study area. The site plan depicts a proposed pervious walking trail within the development

* Following the most direct feasible walking or bicycling route to the nearest point on the development site

OTHER TRANSPORTATION DESIGN CONSIDERATIONS

adjacent parcels?	
The ability for drivers and bus routes to move between developments without using the adjacent roadway network can save time and reduce congestion. Such opportunities should be considered and proactively incorporated into development site plans whenever possible.	
XES (connections to adjacent parcels are planned as part of the development)	
YES (stub outs will make future connections possible when adjacent parcels redevelop)	
NO (the site plan precludes future connections with adjacent parcels when they redevelop)	
NOT APPLICABLE (adjacent parcels are not likely to develop or redevelop in the near future)	
NOT APPLICABLE (the nature of the development or adjacent parcels does not lend itself to interparcel roadway connections)	
No internal roadways are present or proposed. An internal driveway currently exists between the proposed development and existing uses. The site plan does not preclude access between uses from the existing driveway.	ì
10. Does the site plan enable pedestrians and bicyclists to move between destinations within the development site safely and conveniently?	
The ability for walkers and bicyclists to move within the site safely and conveniently reduces reliance on vehicular trips, which has congestion reduction and health benefits. Development site plans should incorporate well designed and direct sidewalk connections between all key destinations. To the extent practical, bicycle lanes or multiuse paths are encouraged for large acreage sites and where high volumes of bicyclists and pedestrians are possible.	
The ability for walkers and bicyclists to move within the site safely and conveniently reduces reliance on vehicular trips, which has congestion reduction and health benefits. Development site plans should incorporate well designed and direct sidewalk connections between all key destinations. To the extent practical, bicycle lanes or multiuse paths are encouraged for large	nd
The ability for walkers and bicyclists to move within the site safely and conveniently reduces reliance on vehicular trips, which has congestion reduction and health benefits. Development site plans should incorporate well designed and direct sidewalk connections between all key destinations. To the extent practical, bicycle lanes or multiuse paths are encouraged for large acreage sites and where high volumes of bicyclists and pedestrians are possible. YES (sidewalks provided on all key walking routes and both sides of roads whenever practical are	nd
The ability for walkers and bicyclists to move within the site safely and conveniently reduces reliance on vehicular trips, which has congestion reduction and health benefits. Development site plans should incorporate well designed and direct sidewalk connections between all key destinations. To the extent practical, bicycle lanes or multiuse paths are encouraged for large acreage sites and where high volumes of bicyclists and pedestrians are possible. YES (sidewalks provided on all key walking routes and both sides of roads whenever practical arbicyclists should have no major issues navigating the street network) PARTIAL (some walking and bicycling facilities are provided, but connections are not	nd
The ability for walkers and bicyclists to move within the site safely and conveniently reduces reliance on vehicular trips, which has congestion reduction and health benefits. Development site plans should incorporate well designed and direct sidewalk connections between all key destinations. To the extent practical, bicycle lanes or multiuse paths are encouraged for large acreage sites and where high volumes of bicyclists and pedestrians are possible. YES (sidewalks provided on all key walking routes and both sides of roads whenever practical arbicyclists should have no major issues navigating the street network) PARTIAL (some walking and bicycling facilities are provided, but connections are not comprehensive and/or direct)	nd

The ability for walkers and bicyclists to move between developments safely and conveniently reduces reliance on vehicular trips, which has congestion reduction and health benefits. Such opportunities should be considered and proactively incorporated into development site plans whenever possible.

connections with adjacent parcels which may be redeveloped in the future?

	XES (connections to adjacent parcels are planned as part of the development)
	YES (stub outs will make future connections possible when adjacent parcels redevelop)
	NO (the development site plan does not enable walking or bicycling to/from adjacent parcels)
	NO (the site plan precludes future connections with adjacent parcels when they redevelop)
	NOT APPLICABLE (adjacent parcels are not likely to develop or redevelop in the near future)
	NOT APPLICABLE (the nature of the development or adjacent parcels does not lend itself to interparcel walking and bicycling trips)
	The proposed site is an infill lot currently being used as a parking lot. External pedestrian facilities provide for connectivity between adjacent parcels. Additional bicycle facilities are planned and programmed for the area and are considered as a part of this development.
1	Does the site plan effectively manage truck movements and separate them, to the extent possible, from the flow of pedestrians, bicyclists and motorists both within the site and on the surrounding road network?
	The ability for delivery and service vehicles to efficiently enter and exit major developments is often key to their economic success. So is the ability of visitors and customers being able to move around safely and pleasantly within the site. To the extent practical, truck movements should be segregated by minimizing the number of conflict points with publicly accessible internal roadways, sidewalks, paths and other facilities.
I	YES (truck routes to serve destinations within the site are clearly delineated, provide ample space for queuing and turning around, and are separated from other users to the extent practical)
	PARTIAL (while one or more truck routes are also used by motorists and/or interface with primary walking and bicycling routes, the site plan mitigates the potential for conflict adequately)
	NO (one or more truck routes serving the site conflict directly with routes likely to be used heavily by pedestrians, bicyclists and/or motorists)
	NOT APPLICABLE (the nature of the development will not generate a wide variety of users and/or very low truck volumes, so the potential for conflict is negligible
RECOM	IMENDATIONS
	Do the transportation network recommendations outlined in the traffic study appear to be feasible from a constructability standpoint?
	UNKNOWN (additional study is necessary)
	YES (based on information made available through the review process; does not represent a thorough engineering / financial analysis)

	NO (see comments below)
	Click here to enter text.
14.	Is ARC aware of any issues with the development proposal which may result in it being opposed by one or more local governments, agencies or stakeholder groups?
	NO (based on information shared with ARC staff prior to or during the review process; does not reflect the outcome of an extensive stakeholder engagement process)
	YES (see comments below)
	Click here to enter text.

15. ARC offers the following additional comments for consideration by the development team and/or the applicable local government(s):

The project proposes three full movement access points within 140 foot span of the property frontage along 13th Street. In the interest of safety and to reduce the adverse effects on traffic flow, consider reducing the number of access points.



Developments of Regional Impact

DRI Home View Submissions Login Tier Map Apply

DRI #2659

DEVELOPMENT OF REGIONAL IMPACT

Initial DRI Information

This form is to be completed by the city or county government to provide basic project information that will allow the RDC to determine if the project appears to meet or exceed applicable DRI thresholds. Refer to both the Rules for the DRI Process and the DRI Tiers and Thresholds for more information.

Local Government Information

Submitting Local Government: City of Atlanta

Individual completing form: Jonathan Lewis

Telephone: 404-330-6145 E-mail: JLewis@AtlantaGA.gov

*Note: The local government representative completing this form is responsible for the accuracy of the information contained herein. If a project is to be located in more than one jurisdiction and, in total, the project meets or exceeds a DRI threshold, the local government in which the largest portion of the project is to be located is responsible for initiating the DRI review process.

Proposed Project Information

Name of Proposed Project: 1105 West Peachtree

Location (Street Address, 1105 West Peachtree Street NW Atlanta, GA 30309

GPS Coordinates, or Legal Land Lot Description):

Brief Description of Project: The proposed 1105 West Peachtree mixed-use development will occupy the site on

the NE corner of 12th & West Peachtree. The project contains approximately 16,858 SF , +/- 81 residential condo units, +/- 156 key hotel, 32 story office tower (770K sf), and structured parking for approximately 1,580 vehicles to support the various

components of the project.

Development Type:

Hotels Wastewater Treatment Facilities (not selected) Office Mixed Use Petroleum Storage Facilities Commercial Airports Water Supply Intakes/Reservoirs Wholesale & Distribution Attractions & Recreational Facilities Intermodal Terminals Hospitals and Health Care Facilities Post-Secondary Schools Truck Stops Waste Handling Facilities Housing Any other development types Quarries, Asphalt & Cement Plants If other development type, describe:

Project Size (# of units, floor area, etc.): See attached Project Summary Description for further detail

Developer: Selig Enterprises, Inc. Mailing Address: 1100 Spring Street

Address 2: Suite 550

City:Atlanta State: GA Zip:30309-2848

Telephone: 404-876-5511

Email: sbaile@seligenterprises.com

Is property owner different (not selected) Yes No from developer/applicant?

If yes, property owner: NA

Is the proposed project

entirely located within your local government's (not selected) Yes No

jurisdiction?

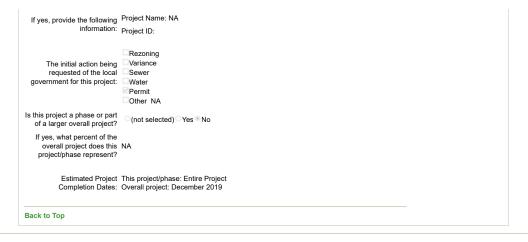
If no, in what additional jurisdictions is the project NA located?

Is the current proposal a

(not selected) Yes No continuation or expansion of

a previous DRI?

1/13/2017 9:20 AM 1 of 2



GRTA DRI Page | ARC DRI Page | RC Links | DCA DRI Page | Site Map | Statements | Contact

© 2017 Georgia Department of Community Affairs

2 of 2



Developments of Regional Impact

DRI Home

Tier Map

Apply

View Submissions

Login

DRI #2659

DEVELOPMENT OF REGIONAL IMPACT Additional DRI Information

This form is to be completed by the city or county government to provide information needed by the RDC for its review of the proposed DRI. Refer to both the Rules for the DRI Process and the DRI Tiers and Thresholds for more

Local Government Information

Submitting Local Government: City of Atlanta

Individual completing form: Monique Forte

Telephone: 404-546-0196 Email: mbforte@atlantaga.gov

Project Information

Name of Proposed Project: 1105 West Peachtree

DRI ID Number: 2659

Developer/Applicant: Selig Enterprises, Inc.

Telephone: 404-876-5511

Email(s): sbaile@seligenterprises.com

Additional Information Requested

Has the RDC identified any additional information required in order to proceed with the official regional

(not selected) Yes No

review process? (If no, proceed to Economic

If ves, has that additional

information been provided to your RDC and, if applicable, (not selected) Yes No

If no, the official review process can not start until this additional information is provided.

Economic Development

Estimated Value at 400,000,000.00 Build-Out:

Estimated annual local tax

revenues (i.e., property tax, sales tax) likely to be generated by the proposed development:

120000.00

Is the regional work force sufficient to fill the demand

(not selected) Yes No created by the proposed

Will this development (not selected) Yes No displace any existing uses?

If yes, please describe (including number of units, square feet, etc): 54,000 square feet of office

Water Supply

Name of water supply provider for this site:

City of Atlanta

What is the estimated water supply demand to be

generated by the project, measured in Millions of .206 MGD

Gallons Per Day (MGD)?

3/20/2017 9:24 AM 1 of 3

Is sufficient water supply capacity available to serve the proposed project?	(not selected) Yes No
If no, describe any plans to e	expand the existing water supply capacity:
Is a water line extension required to serve this project?	(not selected) Yes No
If yes, how much additional	line (in miles) will be required?
	Wastewater Disposal
Name of wastewater treatment provider for this site:	City of Atlanta
What is the estimated sewage flow to be generated by the project, measured in Millions of Gallons Per Day (MGD)?	0.183 MGD
Is sufficient wastewater treatment capacity available to serve this proposed project?	(not selected) Yes No
If no, describe any plans to e	expand existing wastewater treatment capacity:
Is a sewer line extension required to serve this project?	(not selected) Yes No
you, now much additional	
How much traffic volume is expected to be generated by the proposed development, in peak hour vehicle trips per day? (If only an alternative measure of volume is available, please	Land Transportation y 6,000 new daily external trips to be generated
provide.) Has a traffic study been performed to determine whether or not transportation or access improvements will be needed to serve this project?	○(not selected) ◎ Yes ○ No
Are transportation improvements needed to serve this project?	(not selected) Yes No
If yes, please describe below	w:See CALYX Traffic Study
	Solid Waste Disposal
How much solid waste is the project expected to generate annually (in tons)? Is sufficient landfill capacity	e 360 tons annually
available to serve this proposed project?	(not selected) "Yes No
If no, describe any plans to	expand existing landfill capacity:
Will any hazardous waste be generated by the development?	○(not selected) ○ Yes ® No
If yes, please explain:	
	Stormwater Management
What percentage of the site is projected to be impervious surface once the proposed development has been constructed?	
project's impacts on stormwater. An outlet contro	posed (such as buffers, detention or retention ponds, pervious parking areas) to mitigate the ater management:An underground stormwater detention vault will be utilized to detain of structure will be installed to allow the stormwater to release over time at an allowed rate per ter Ordinance. Some retention will also be provided onsite by utilizing green roof/rooftop ements.

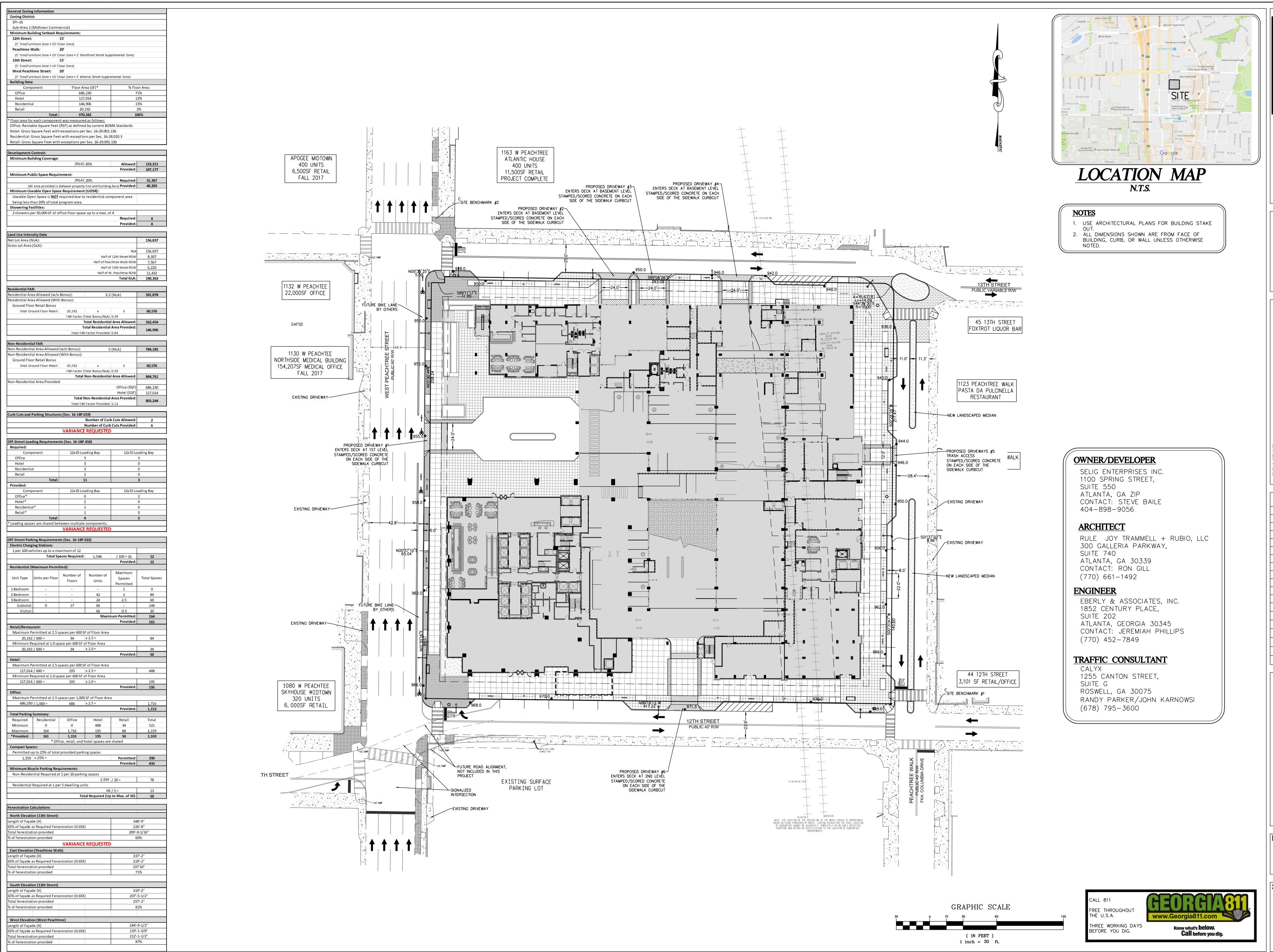
2 of 3


Environmental Quality	
Is the development located within, or likely to affect any of the following:	
Water supply watersheds?	(not selected) Yes No
Significant groundwater recharge areas?	(not selected) Yes No
3. Wetlands?	(not selected) Yes No
4. Protected mountains?	(not selected) Yes No
5. Protected river corridors?	(not selected) Yes No
6. Floodplains?	(not selected) Yes No
7. Historic resources?	(not selected) Yes No
8. Other environmentally sensitive resources?	(not selected) Yes No
If you answered yes to any question above, describe how the identified resource(s) may be affected:	
Back to Top	

GRTA DRI Page | ARC DRI Page | RC Links | DCA DRI Page | Site Map | Statements | Contact

© 2017 Georgia Department of Community Affairs

3 of 3





TEL770.452.7849 FAX770.452.0086 1852 CENTURY PLACE, SUITE 202 ATLANTA, GEORGIA 30345 WWW.EBERLY.NET

LAND PLANNING

CIVIL ENGINEERING

LANDSCAPE ARCHITECTURE

C I I K E E 6

LAND LOT 106
17TH DISTRICT
CITY OF ATLANT

REVISIONS:

SCALE:

DATE:

DRAWN BY:

PROJECT MANAGER:

QA/QC CHECK:

PROJECT NO.

16 - 061

SHEET NO.

SAP1.0